


GUIDES AND FOLDERS

KDLY

CATALOG NO. 4550L 1/5



8

BC-126 February 1974

FREQUENCY MODULATION **BROADCASTING STATION LICENSE RECORD**

Date first licensed 3-11-76

Name of licensee Fremont Broadcasting, Inc.

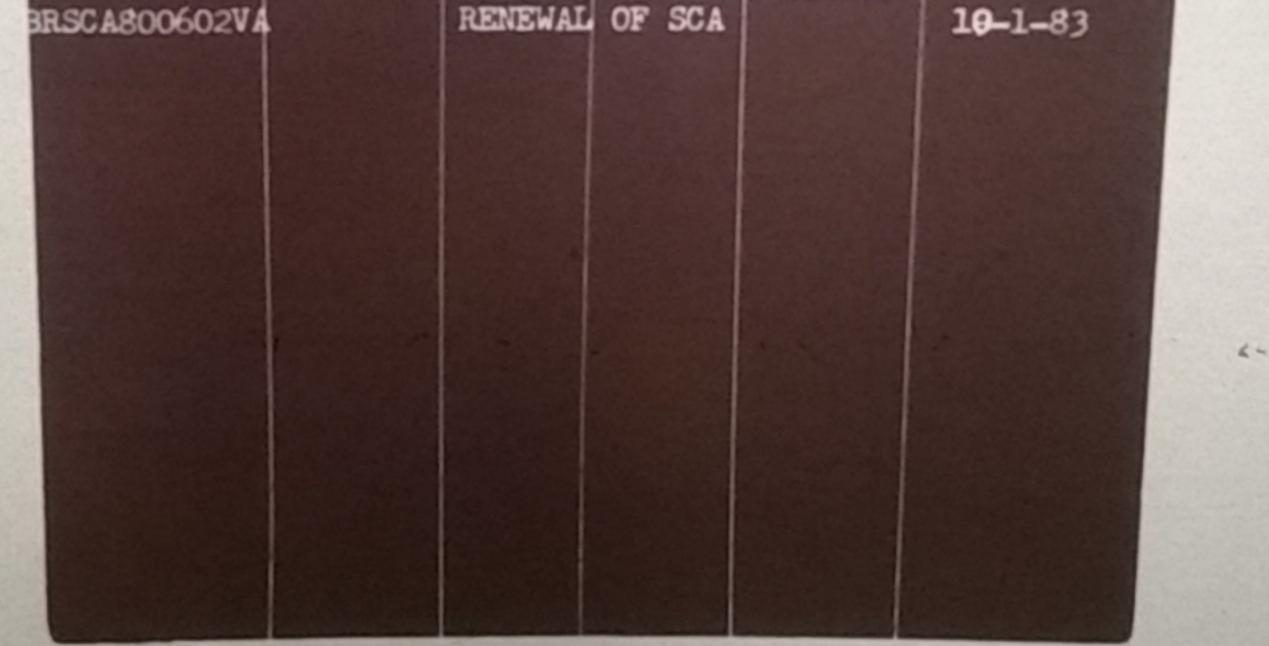
x 2.5 miles N.E. of city limit Lander, Wyoming Kast on U.S. Hgwy. 287, NW of Lander City limits, Wyoming (PH 2-27-75 Transmitter location .

U.S. Hwy 287, 0.3 miles N.W. of Lander, Wyoming Main studio location

Call letters K D L Y Station location Lander, Wyoming

CONSTRUCTION PERMIT AND LICENSE RECORD

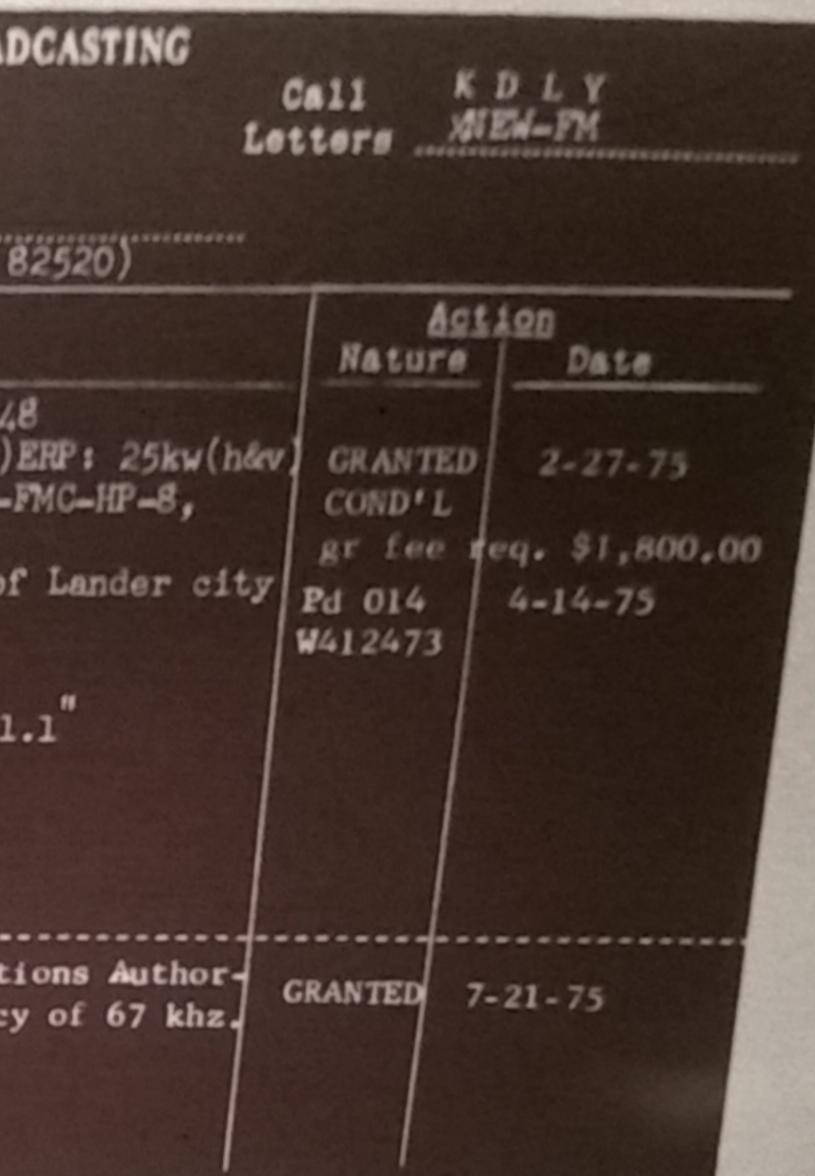
	Name and and a state of the second second			Contraction of the local division of the loc	a set of the set of the set of the set of the
Appl.	Date		1000	Time	Period
No.	Issued	Freq.	Power	Div.	From- To
TIME ADDE	0.07.75	07 SMU-	FP D: 25	L. CHEVY	U 2-27-76
BPH-8904	2-27-75	V) AVA	Class.	CH CHERY /	0 2-21-10
HAAT: minu	s 4301111				
		the second s	NEW FM		
BPH-8904(1	the second se	on other Designation of the local division o	etters	nssigned	
EBSA	6-23-75	summer of the local division of the local di	7 KHz.		
BSCA-1483	7-21-75	and the second s	PROPERTY AND INCOME.	EL. CHENA	11 0 07 74
BMPH-14,553					
	8 4201 E (h	(RC)	n-8904)	eng trans	, ant, & TPO
(L)	3-11-26		.0007		10 1 77
BRH-3140	10-05 5-1	E DEN		1 1 1 1 1 1 1 1 1 1 1 1 1 1 1 1 1 1 1	ev - 10-1-77
and the second se	10-28-77	(S) KEN.	P LIG		10-1-80
BRSCA-1483			SCA	= = = = =	
BPH-11103	And other and the	the second se			C 10-17-79
and the second s	(H&V)		the state of the second st	TPO: 20kw	
(L)	CP to chg	. TL make	chgs.	in ant. sy	S. ERP
BMPH- 790724	AL 10-3-7	MP(BPH	11,103)	to chg. II	., 3-3-80
(L)		ERP, HA	AT & TPD		
BLH-800226A	10-6-80	97.5mhz	ERP: 62k	w(H&V)]	0-1-83
BRH800602VA				PH-11103,	
		mod.) fo	r change	3.	
		RENEWAL	AND MODEL	FICATION	



Form BC-121 September 1969

APPLICATION RECORD - BROADCASTING

Name Fren Land	mont Broader	(PO Box 430, Lander, Wyoming 8
File No.	Dated	Application for
BPH-8904 R & F #295837 \$200 CODE: 013 PRESS: APP PRESS: APP PN REC'd:	2-25-74 3-25-74 3-25-74 1974 4-22-74	CP for New FM on: 97.5mhz. #248 HAAT: minus 434'(h&v)E Trans: GATES-FM-7.5H3; Ant: CCA-F 8 sects.(h&v). TL: E. on U.S. Hwy. 287, at NW of Limits, Lander, Wyoming SL: Same as Transmitter
AMENDED AMENDED AMENDED	12-13-74 2-19-75 2-27-75	42° 50' 34.6" - 108° 44' 41. Atty - Lois S. Schwartz Engr
BSCA-1483 R & F #437005\$100 Code 057 PRESS	5-2-75 6-9-75 6-11-75	Request for Subsidiary Communicati ization on a sub-carrier frequency Atty: Lois S. Schwartz F.c.c. WASHINGTON. D. C.



Form BC-121 September 1969

APPLICATION RECORD - BROADCASTING

	er, Wyoming	sting. Ing.
File No.	Dated	Application for
BMPH-14,553 R & F #434688\$200	5-17-75 5-30-75 6-4-75	MP(BPH-8904) to change trans. (Co chg. ant. (COLLINS 37CP-6, 6 sect TPO; chg. HAAT: minus 424 ft.(H&V
Code 001 PRESS J	JL 29 1975	Atty: Lois Schwartz Engr: Donald L. Markley
REFUND \$100	7-24-75	
BLH-6872 Rec'd	10-10-75 10-17-75	Lic.(BPH-8904, as mod.) - New sta Transmitter: COLLINS, 831G-2.
W 489577-\$10 Amended & F PTA	11-18-75	cor. OHAG: 214'
	11-24-75 EC 8 1975	Atty: Lois Siegel Schwartz
BRH-3140	5-28-77	RENEWAL OF LICENSE
E-SEA-1483		RENEWAL OF SCA
R & F PN Recd.	6-1-77	AMENDED 8-16-77 re: EEO
PRESS	JUL 8 1977	F.C.C WASHINGTON. D. C.

#2

97.5mhz.

Call Letters KDLY

OTTING GOLD	Nature	-	
OLLINS 831F-1 ts.(H&V); chu V)		8-11-75	
••	GRANTED	3-11-76	
	GRANTED	10-28-77	

Form BC-121 May 1976

#3

.

APPLICATION RECORD - BROADCASTING

Name	mont Broa nder, Wyomi	dcasting, Inc. ng
File No. BPH-11103 Rec'd Filed PRESS: JN PN FILED	Dated 4-17-78 5-1-78 5-1-78 N 2 8 1978 6-1-78	Application for Construction permit to chg TL: 2.1 city limit, Lander, Wyoming; add n (U.S. Highway 287, 0.3 miles NW of at main studio location; make chg (decr hght) ERP:61.6KW(H&V) and HA 42° 50' 58" 108° 40' 17" ATTY: Lois Schwartz
BSCA- R & F	3-15-78 5-1-78	ENGR: D.L.Markley & assoc(Peoria,) Request for Subsidiary Communication Authorization on a subcarrier frequence 67 khz. Atty: Lois Siegel Schwartz
RESUBMITTED	6-28-78	P.C.C. WASHINGTON, D.C.

97.5MHz

Call LettersK.D.L.Y

	-		-
	Act	190	
	Nature	Date	
5 miles NE o remote contro f Lander, Wyo in ant sys AAT: 277'(H&W	i níng)	10-17-78	
tons quency of	STURNED		1
RE	TURNED 7 Unnecess		

APPLICATION RECORD BROADCASTING 97.5MHz.

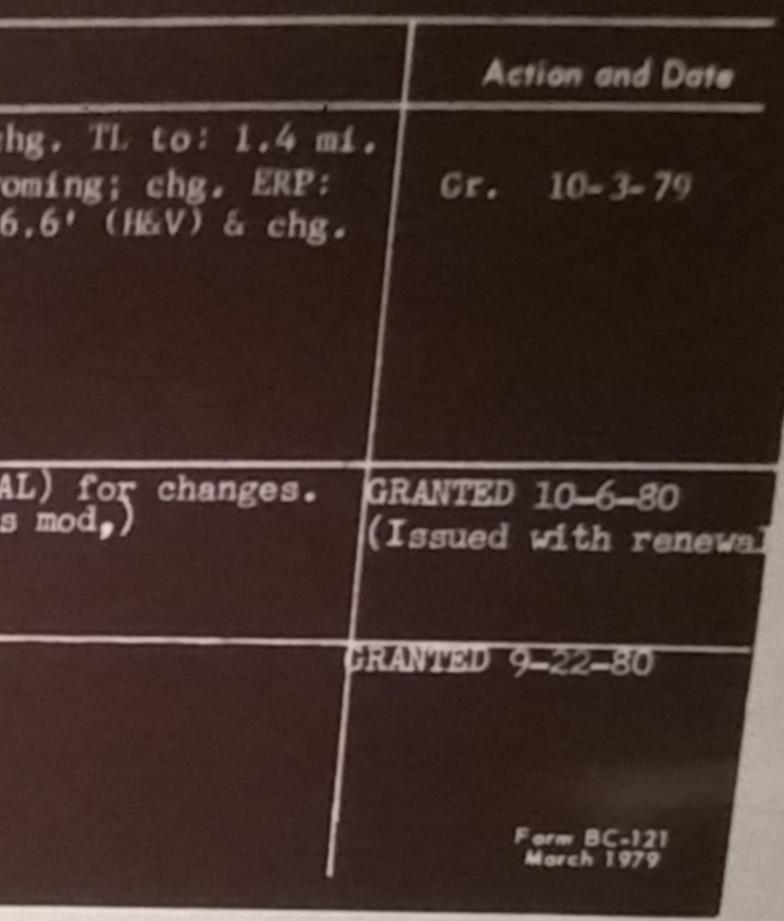
Name: FREMONT BROADCASTING, INC.

Station Location: LANDER, WYOMING

#4

		and an other than the second
File No.	Date	Description
BMPH790724AL PRESS (0)	16 6 1979	Mod. of CP (BPH-11,103) to ch bearing 260° from Lander, Wyo 61.6KW (H&V); chg. HAAT: -416 TPO. 40° 49' 20" 108° 45' 48" Atty. Louis S. Schwartz
BLH-800226AA PTA PRESS	MAR 25 19	License to cover (BMPH-790724A Atty: none (BPH-11103, as 80
HRH800602VA HRSCA800602VA HRESS JUL 3 1980 302 2/26/50		Renewal of License Renewal of SCA Atty. David Myers (Fowler & Meyers, p.C.)

Call Latters: K D L Y



About the History Cards ...

History Cards were first used by the Department of Commerce to keep track of applications filed by, and changes to, the earliest AM broadcast stations in the early 1920s. The records were subsequently transferred to the Federal Radio Commission in 1927, and after that to the Federal Communications Commission when that agency was created in 1934. These cards gradually grew into a large card file.

FM History Cards were initiated in the early 1940s, with the authorization of the earliest FM stations in the FM band, then at 42 to 50 MHz. (The band was shifted to its present location, 88 to 108 MHz, in 1946.) History Cards remained in use until the creation of the first computerized database in 1980 to track broadcast applications, the Broadcast Application Processing System (BAPS). However, the Commission did not transfer the data from the History Cards to the new system. Instead, it retained the History Cards in their original form for reference.

In 1999, the Commission moved to a new location (445 12th Street SW), and also at that time created the successor database to BAPS, the Consolidated DataBase System (CDBS). Prior to that move, the History Cards were transferred to microfiche by a contractor (only a few sets of microfiche exist), and the original paper cards were destroyed. The History Cards were stored on the microfiche as negative images, like those you see above.

History Cards contain very brief entries and notes about station facilities, applications, and ownership. They are not, and never were intended to be, a comprehensive record of a station's operations. Nevertheless, they can be useful to help determine, for example, when a station first went on the air and its call letters at that time. History Card comments were generally typed onto the cards, and thus some records will show more faintly or with more smudging than others, depending on the quality of typewriter and ribbon then used. Occasional handwritten comments, corrections, and strikeouts may also be found. Cards may be incomplete, missing, or occasionally out of sequence.

The History Cards are presented here as they were copied to microfiche, to preserve this record for public use, and with the hope that they will be of value to future researchers of radio station history.

